Planning Committee Presentation 12th June 2023

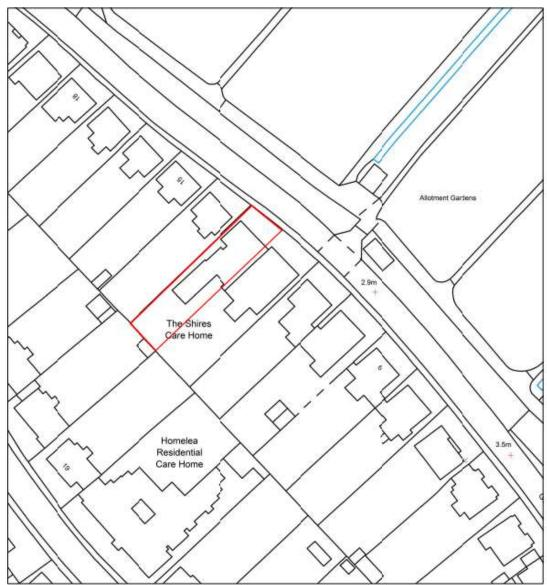


220961 13 Gorringe Road, Eastbourne


Change of Use from Residential Care Home (C2 use) to 11 bedroom HMO (Sui Generis use) with associated bin and cycle storage area



Site Location Plan (1)



Aerial View of Application Site



Pre-Existing Floor Plans



Proposed Floor Plans



Photograph of larger room



Photograph of mid-sized room



Photograph of smaller room



Photograph of shared kitchen / dining space



Photograph of hallway and laundry facilities



220339 Lion Works, Sidley Road, Eastbourne

Demolition of the existing building and erection of 5no. 2 x bedroom dwellings



Site Location Plan 1



Aerial View of Application Site (1)



Aerial View of Application Site (2)

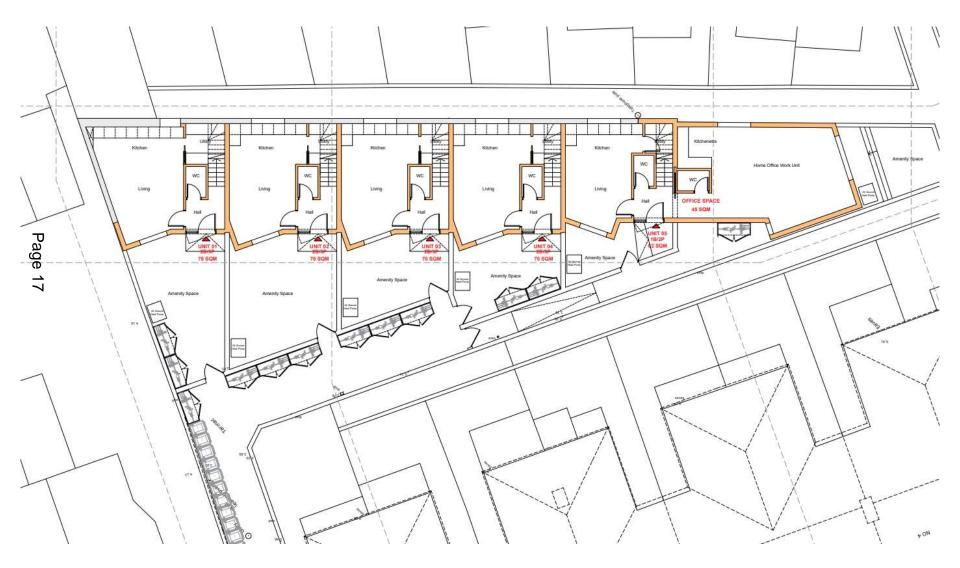


Proposed Ground Floor Plans

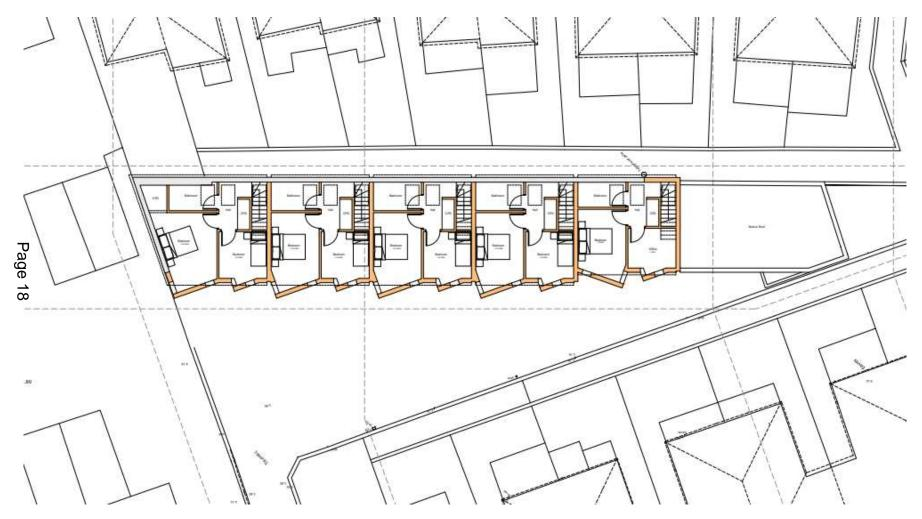


Page 16

Proposed Ground Floor Plans - Focussed



Proposed First Floor Plans

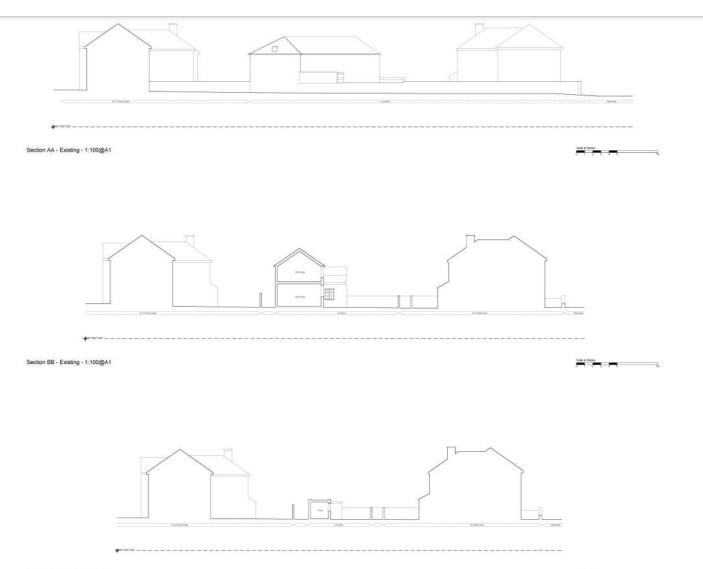


Proposed Roof Plan



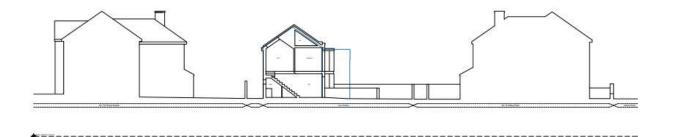
Page 19

Existing elevations and site sections



Proposed elevations/sections (1)

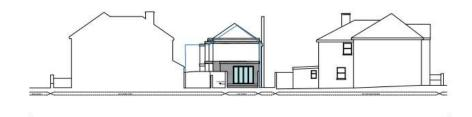




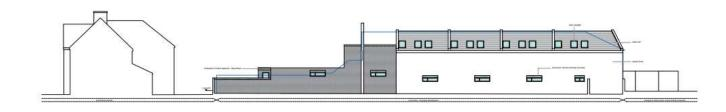
Section BB - Proposed - 1:100@A1

The last

Proposed elevations/sections (2)



Section DD - Proposed - 1:100@A1



Section EE - Proposed - 1:100@A1





230202 24 Hurst Road, Eastbourne

Variation of a condition 2 (Approved Plans) following grant of planning permission 26/10/2022 (ref 220566) to include additional bedrooms to form 3no four-bedroom dwellings



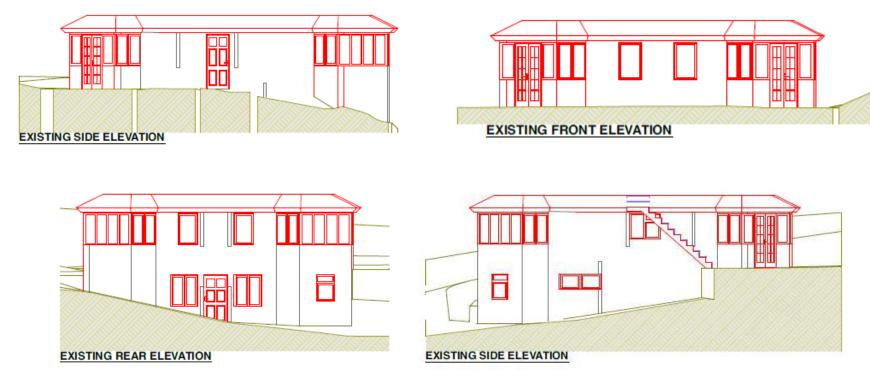
Site Location Plan (2)



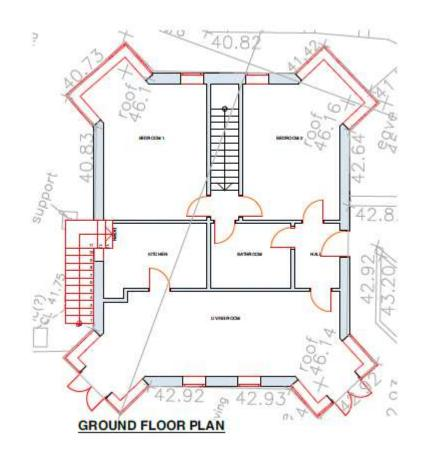
Aerial View of the Site

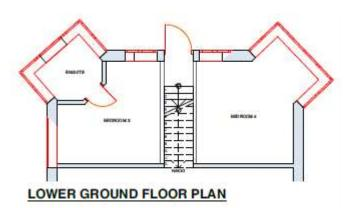


Pre-Existing Elevations



Pre-Existing Floor Plan



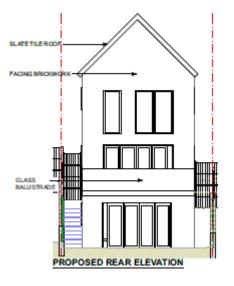


Block Plan approved under 220566

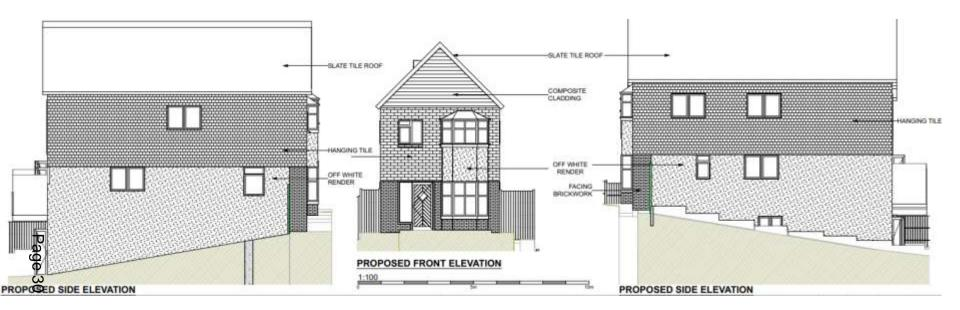


Original Elevations - Plot One



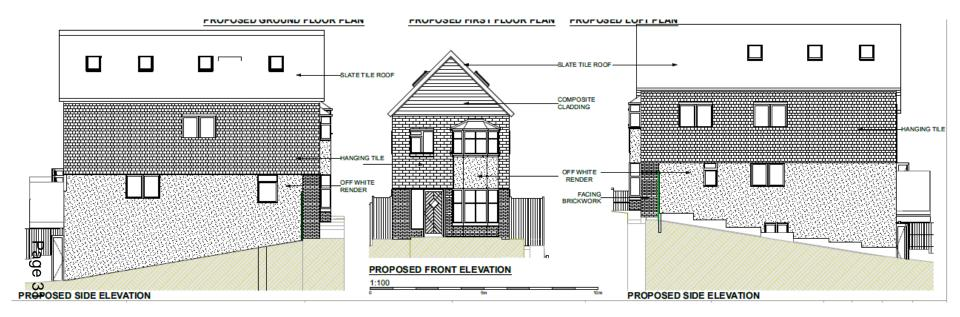


Amended / Approved Elevations - Plot One





Proposed Elevations - Plot One

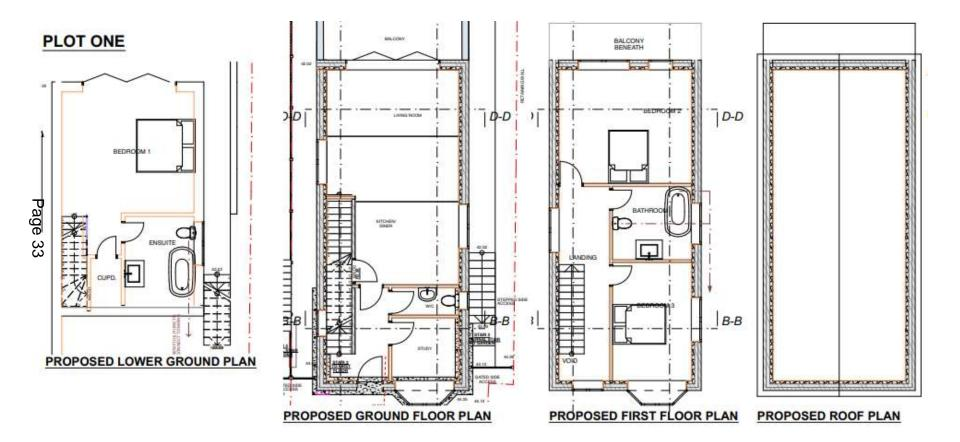




Proposed Sections across all plots



Approved Floor Plans - Plot One



Proposed Floor Plans - Plot One

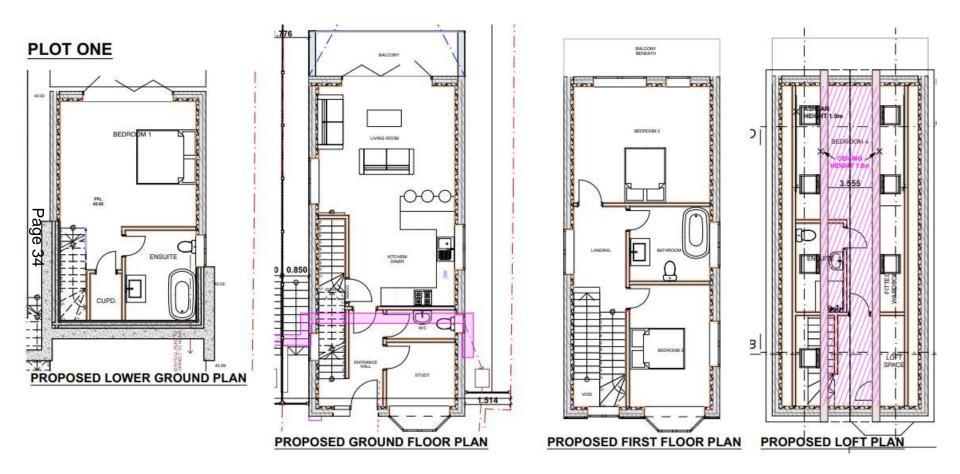


Photo looking into the Site



Photo looking out from the site



Photo looking towards 72 Hurst Road



Photo looking towards Burton Road with pre-existing dwelling

